URBANMOBILITY DAYS2023

Safe Urban Public Space for Children











One third of roadrelated child injuries happen within 250m of a school





One in ten child road deaths happens within 250m of a school

Safe Urban Public Space for Children

• Moderator: Claire Depré - European Commission, DG MOVE - Head of Unit Road Safety

Speakers:

- Annemie Drieskens President, COFACE Families Europe (EU)
- Susanna Hauptmann Radland Managing Director, Radland Lower Austria (AT)
- Ana Luz Jiménez Ortega Head of Seville Unit. Coordinator for Andalucia. Traffic General Directorate Ministry of Interior. (ES)
- Tracey Lydon An Taisce the National Trust Programme Manager, Safe Routes to School (IE)
- Eva Oosters City of Utrecht Deputy mayor for environment and zero-emission transport (NL)

URBANMOBILITY DAYS2023

Safe Urban Public Space for Children

















Triggering attentiveness by colourful road designs

An Austrian pilot project at a provincial town in the federal region of Lower Austria

UMD, 5th October 2023 "Safe Urban Public Space for Children"

PILOT PROJECT – COLOURFUL ROAD DESIGN




- City of Perchtoldsdorf (≈15.000 inhabitants)
- Project partner
 - KFV (Austrian Road Safety Board)
 - Con.sens Traffic planning & mobility design



Karte: NordNordWest, Lizenz: Creative Commons by-sa-3.0 de

TYPOLOGIES / DESIGNS





Typ 1: Passage through road

Typ 2: crossing plateau









APPLICATED DESIGNS I


Typology 2 "passage through road"

Two-coloured belt / shark theeth









APPLICATED DESIGNS II

Typology 1 "crossing point" (school environment)

Two-coloured several, small structured triangular patterns

















Thank you!

Susanna Hauptmann

Radland Niederösterreich – Agentur für Aktive Mobilität Geschäftsführerin

Radland GmbH Werkstättenstraße 13, 1300 St. Pölten Mob: +43-664-8271071 susanna.hauptmann@radland.at www.radland.at



URBANMOBILITY DAYS2023

Safe Urban Public Space for Children

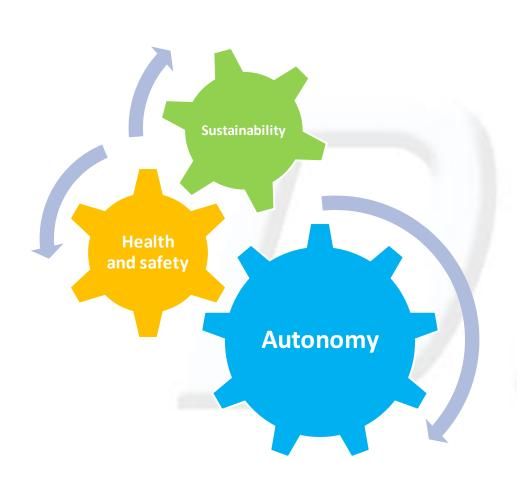












Surveys

Students / Family / Teachers, AMPA

Location of addresses

Analysis and characterization of the environment / Geolocation of addresses / Preparation of heat maps / Identification of potential itineraries

Stakeholders meeting

Sharing of needs between the Administrations involved and the School.

Establishment of itineraries

Definition of itineraries / Definition of meeting points

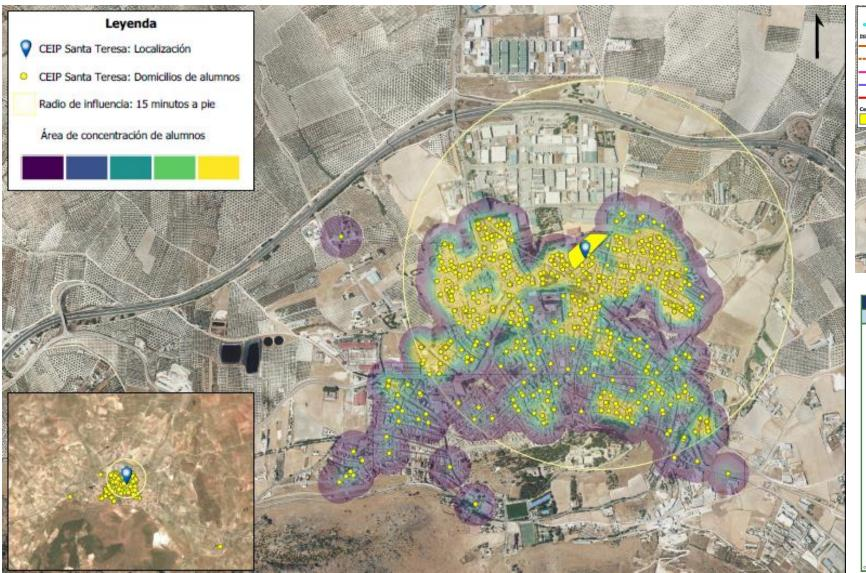
Field work

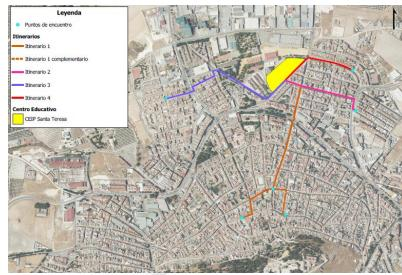
Analysis of interventions to improve road safety and traffic calming.

Development of monitoring program

Establishment of indicators / Evaluation of indicators







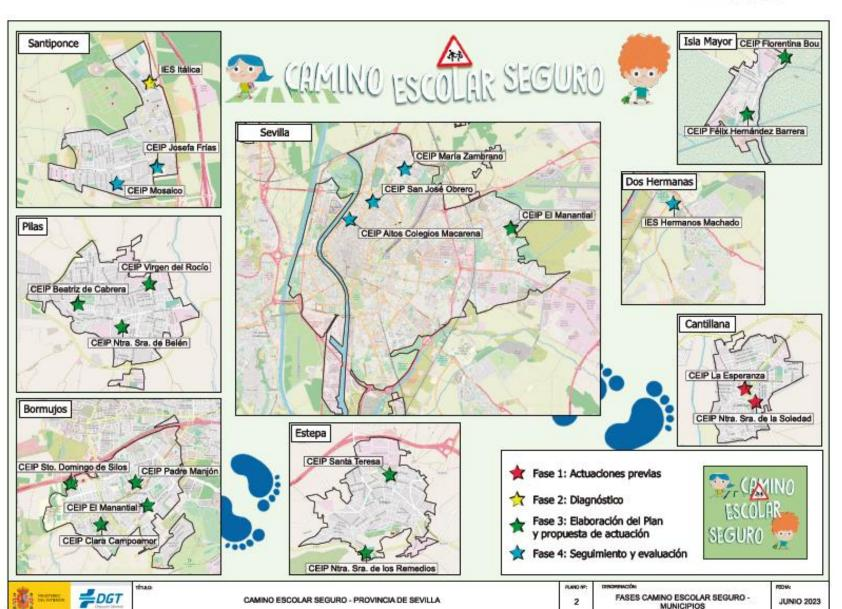




JUNIO 2023

MUNICIPIOS





CAMINO ESCOLAR SEGURO - PROVINCIA DE SEVILLA:













Join us on slido.com at #UMD2023

Click on the BRUSSELS room







